The role of soil management and temporal variations on effectiveness of temporary storage areas for surface runoff attenuation Martyn Roberts^{1,2}, Josie Geris², Paul Hallett², Mark Wilkinson¹ ¹ James Hutton Institute Aberdeen, United Kingdom² University of Aberdeen, Aberdeen, United Kingdom Email: m.roberts.20@abdn.ac.uk Twitter: @Martyn20Roberts www.hydronationscholars.scot

1. Introduction



Temporary storage areas (TSA) are a flood risk management concept that aim to attenuate surface runoff, providing additional storage during flood events that then drain shortly after the event. They vary from the micro-scale (~0.05m³) to large retention ponds (~10,000m³),

but all utilise soil hydrological processes to mitigate flood risk.

2. Aim and objectives

Project Aim: Understand the role of scale, place and time on the functioning of TSAs in the context of flood management.

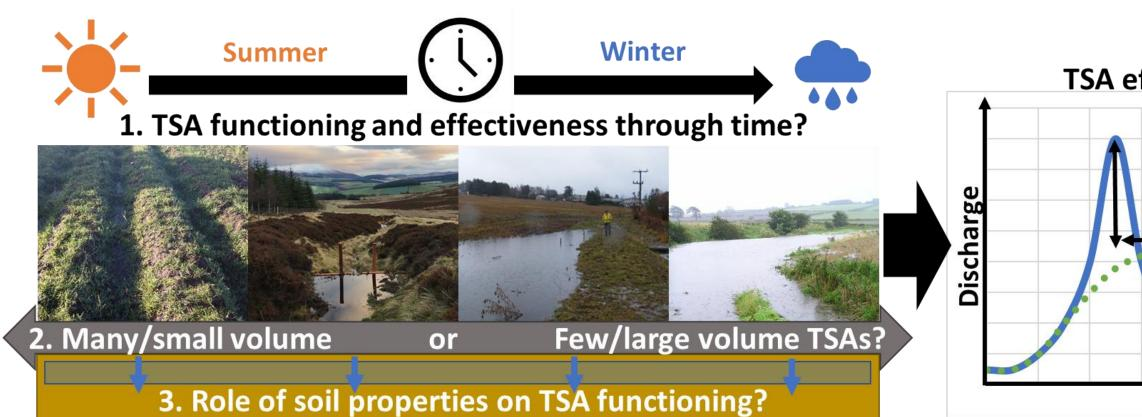
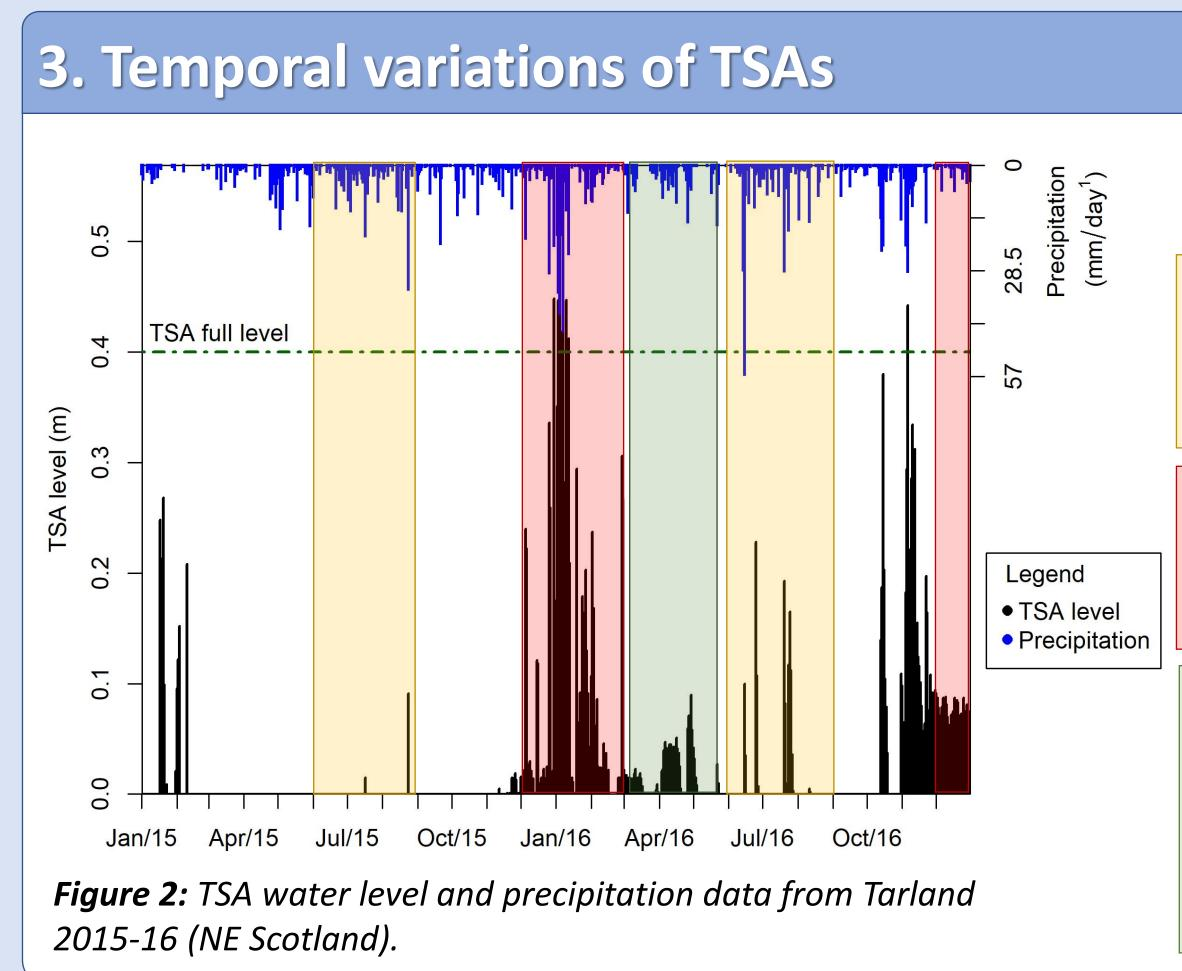


Figure 1: Three research questions the project will focus on to increase TSA understanding.

Objectives:

- 1. Analyse existing TSA datasets to measure TSA functioning.
- 2. Explore how soil management and temporal variations impact upslope runoff generation and TSA drainage.
- 3. Evaluate the relative role of scale, place and soil properties on TSA functioning.
- 4. Develop a decision support framework tool.



4. TSA hydrological monitoring

TSA effectiveness -Flood ••• TSAs Flood risk reduction

Temporal variations

Summer Infiltrationexcess overland flow

Winter Saturationexcess overland flow

> **Post winter** How do soils degrade and recover following flooding?

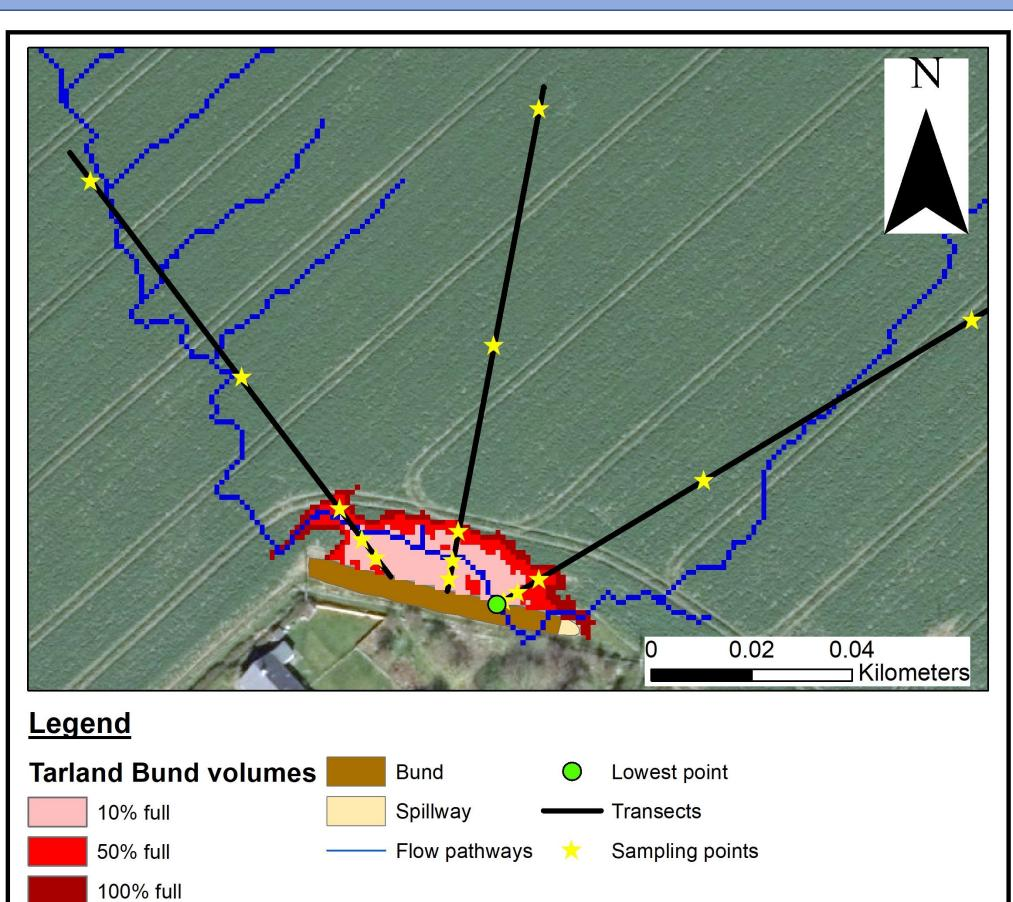


Figure 3: Spatial sampling design to assess soil hydraulic properties within the TSA footprint and contributing area.

5. Methods

• Temporal variability of soil properties will be studied at 4 bunded sites across Scotland for 2 summers and 2 winters.

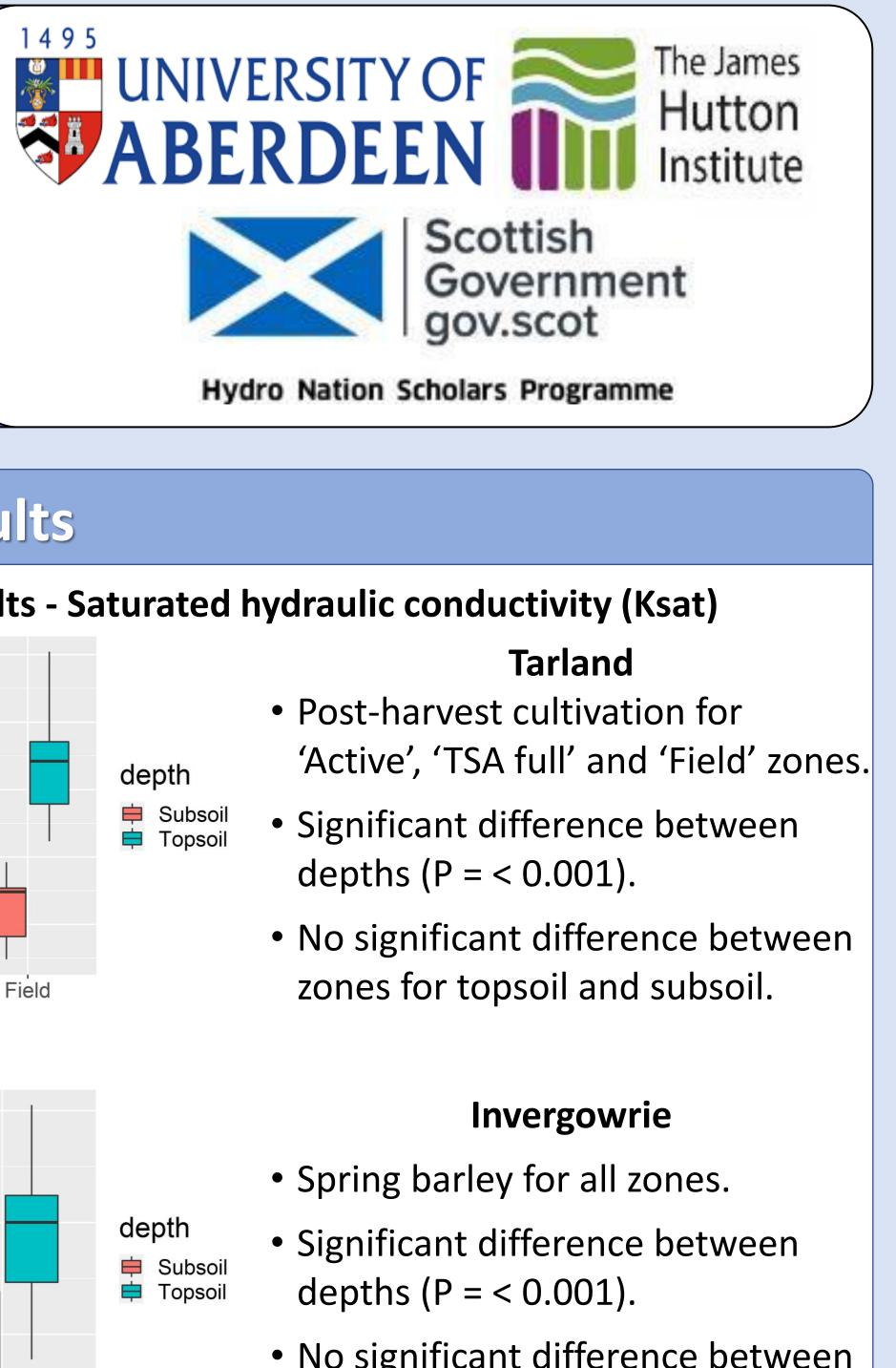
- Intact soil cores will be taken at 0-10cm and 20-30cm depths (see Fig.3).
- Key soil hydrology measurements
- Saturated hydraulic conductivity (Ksat) – laboratory and field.
- Macroporosity.
- Bulk density.
- Soil water retention curve.



Intact soil cores







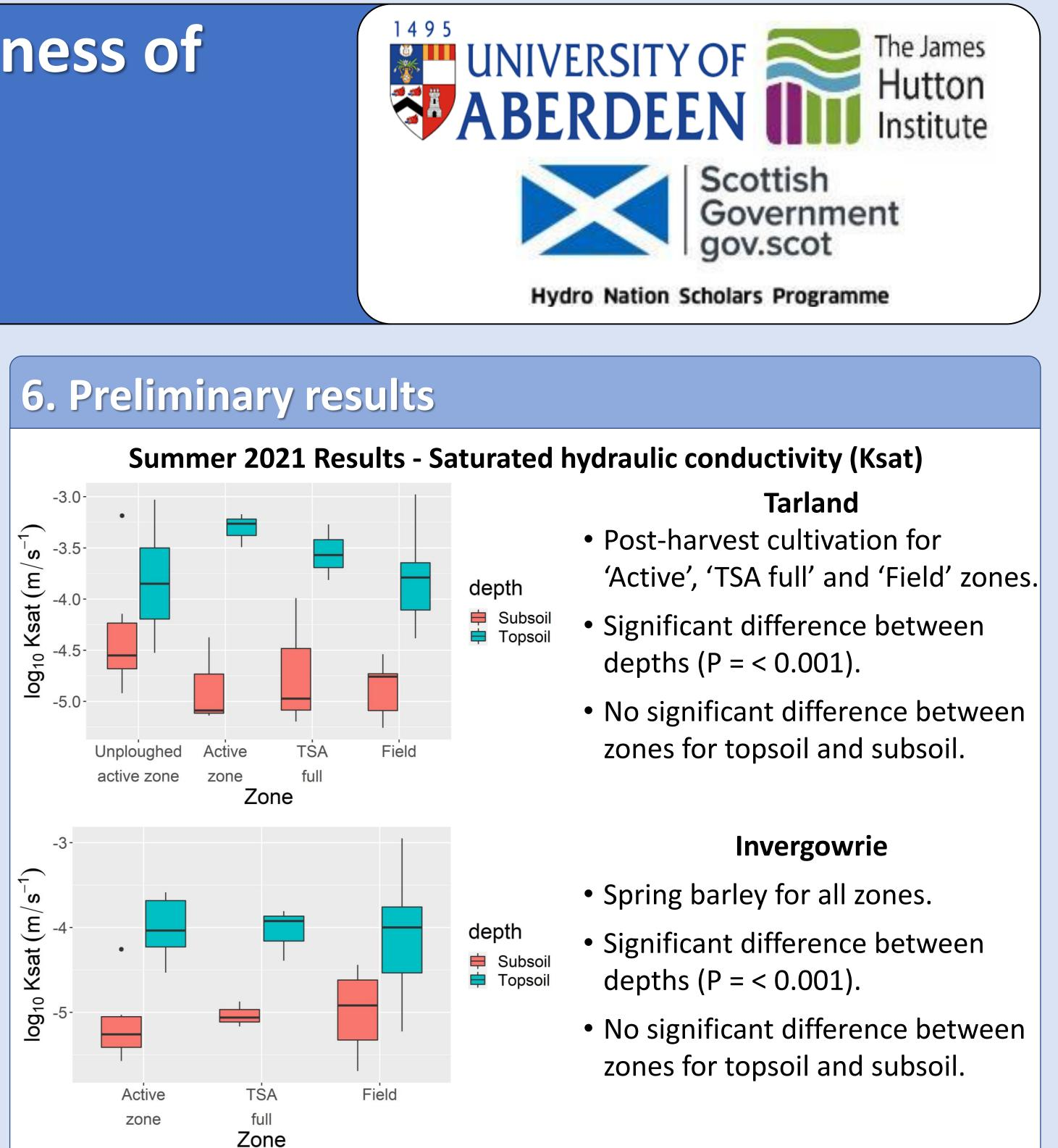
10% full = Active zone. Flooded during small to medium events and inundated for the longest time. 6 sampling points.

50-100% full = TSA full. Only active during large storms e.g. Storm Frank. 3 sampling points.

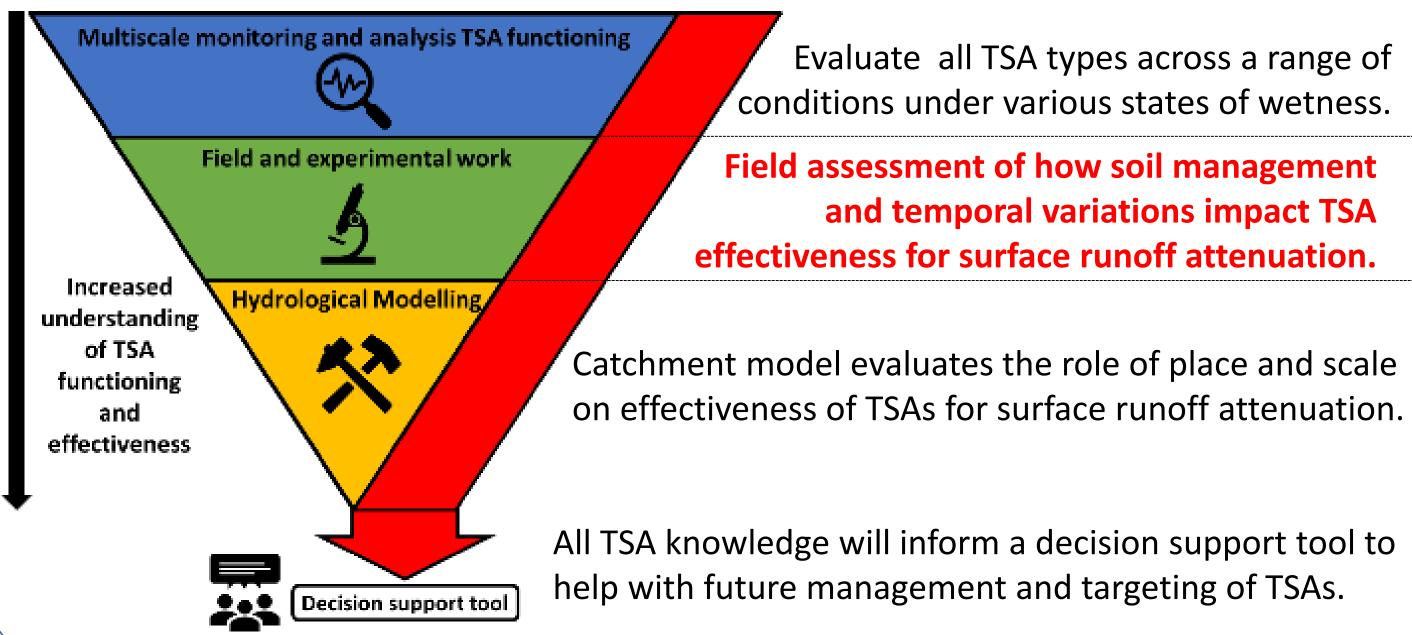
Field. Control points to compare changes in soil properties. 6 sampling points.



Transect and water level recorder



7. Future work



8. Summary



Climate change and seasonal extremities will likely have a profound impact on soil hydrology and TSA performance, highlighting the importance of temporal variability for TSA understanding.

Preliminary results suggest that Ksat does not vary between zones and there is no soil degradation following inundation. Therefore, TSAs remain effective at transporting water through the soil profile and future modelling is simplified.

Soil is a key factor determining TSA functioning. The findings will be used to understand the interaction of TSAs with soils and how local soil hydrological changes can be transferred to flood risk reduction downstream.